



MEETING AGENDA

THURSDAY, MARCH 28, 2019 12:00 P.M.

CDA PUBLIC LIBRARY: COMMUNITY ROOM

IGNITE CDA/COEUR D'ALENE CITY COUNCIL WORKSHOP

A. CALL TO ORDER

*All items listed may be action items.

B. WORKSHOP: ignite cda Lake District Project Funding Priorities

- Presentation: Potential Lake District Projects
 - o Tony Berns / Phil Boyd

C. DISCUSSION

- Priority Ranking Discussion of Potential Lake District Projects
 - o Tony Berns

D. ADJOURNMENT

NOTE: The City will make reasonable accommodations for anyone attending this meeting who require special assistance for hearing, physical or other impairments. Please contact the City Clerk at (208) 769-2231 at least 72 hours in advance of the meeting date and time.

[•] Ignite cda's <u>Vision</u> is to be a catalyst for positive change in the creation of an exemplary 21st Century city; a city in which economic prosperity, quality housing and employment opportunities are available to all.

[•] Ignite cda's <u>Mission</u> is to bring together resources to achieve Coeur d'Alene's vision of a diverse, sustainable community with healthy neighborhoods, a vibrant central city, a strong regional economy, sustainable, superior public open spaces, and quality jobs and housing for all.

Memorandum

TO: Mayor Widmyer and City Council Members

FROM: Bill Greenwood, Parks and Recreation Director

SUBJECT: March 28, 2019 ignite CDA/City Council Lake District Workshop

DATE: March 25, 2019

CC: Chairman Cranston, and Commission Members, Tony Berns, ignite CDA, Phil Boyd, P.E.

Welch Comer Engineers

Mayor Widmyer and Council Members:

At the regular Parks and Recreation Commission meeting on March 18, 2019, Phil Boyd and Dell Hatch presented potential additional Atlas public space projects and potential BLM corridor ("Lacrosse Park") projects. They also presented information about the base Atlas project referred to as "Clean and Green" which is the currently budgeted by ignite CDA. The Commission received public input after the presentation and then had a very good discussion about the potential additional projects to develop the prioritization list that Mayor Widmyer had requested from them.

The following table provides the Commission's prioritization list, along with estimated project costs and a running total. You will note the Commission added a definition to each of their priorities to communicate their priority "criteria." Based on the Commissions discussions, I think they would be very pleased for our community if ignite CDA were able to fund priorities 1 and 2 at both Atlas and BLM. In the event funding does not permit, priority 1 projects will result in the Atlas waterfront public space becoming an outstanding addition for our community and establish the "bones" of a future Lacrosse Park. The Lacrosse Park "bones" will allow the community to use and enjoy the BLM property and allow our Parks staff to properly maintain that area.

ority	Atlas Waterfront		imated Cost	Running Total		
	Additional Pedestrian Accesses to River	\$	1,300,000	\$	1,300,00	
Desired park amenity that can't be cost efficiently constructed in the future without substantial and costly impacts to existing parking infrastructure.	Beach with Accessible Beach Area	\$	650,000	\$	1,950,00	
	Accessible Kayak/SUP Board Launch	\$	250,000	\$	2,200,00	
	Water Access Dog Park	\$	65,000	\$	2,265,00	
	Natural Style Playground	\$	75,000	\$	2,340,00	
	Food Truck Vendor Area	\$	50,000	\$	2,390,0	
	Park Maintenance Building	\$	115,000	\$	2,505,0	
	Vendor / Police Building	\$	115,000	\$	2,620,0	
	Suzanne Trail Crossing w/ Calming	\$	100,000	\$	2,720,0	
	Atlas Waterfront Subtotal	\$	2,720,000			
	Lacrosse Park					
	Lacrosse Rd and Signal Bases / Conduits	\$	890,000	\$	3,610,0	
	Parking Lot	\$	280,000	\$	3,890,0	
	Site Remediation with Dryland Native Grasses	\$	390,000	\$	4,280,0	
	Lacrosse Park Restroom and Picnic Shelter	\$	300,000	\$	4,580,0	
	Lacrosse Park Subtotal	\$	1,860,000			
	Atlas Waterfront					
Desired park amenity that can be cost efficiently constructed in the future without impacting existing park infrastructure.	East Day Use Docks	\$	240,000	\$	4,820,0	
	East Vendor Docks	\$	240,000	\$	5,060,0	
	Atlas Waterfront Subtotal	\$	480,000			
	Lacrosse Park					
	Gravel Walking Paths	\$	40,000	\$	5,100,0	
	Spokane River Picnic Shelter	\$	150,000	\$	5,250,0	
	Lacrosse Park Subtotal	\$	190,000			
A successful description of the	Atlas Waterfront					
 Potential park amenity that requires additional cost analysis and public input. 	West Annual Lease Docks	\$	720,000	\$	5,970,0	
	West Day Use Docks	\$	150,000	\$	6,120,0	
	Landscape Water Feature	\$	40,000	\$	6,160,0	
	Atlas Waterfront Subtotal	\$	910,000			

Lake District Corridor Potential Projects Evaluation

March 28, 2019









igniteCDA Lake District Project Funding Priorities Workshop

<u>Agenda</u>

- ➤ Presentation: Potential Lake District Projects
- ➤ Priority Ranking of Potential Lake District Projects











ignite CDA Project Evaluation Criteria

- Economic Value
 - · Generates tax Increment
 - Stimulates private investment
- Community Value
- · Project is part of an existing plan
- Cost
- Time to completion
- · Other criteria?









Potential Project		Est. Cost - Low End		Cost - High End	Est. Fiscal Year	Prio
Midtown RFP Assistance - Public Improvements	S	100,000	\$	250,000	2020	
Midtown Parking Enhancements / Acquisitions	\$	100,000	S	250,000	2019-2021	
UP RR r-o-w Project Assistance (all \$\$ go to Lacrosse effort)	S		S	-		П
Performing Arts Center	\$		S			П
Phase 1 Lacrosse, Road to Parking Lot, Signal Bases and Conduits at NW Blvd	S	890,000	S	979,000	2020-2021	П
Phase 2 Lacrosse Avenue Connection (50% of project cost - public investment)	S	1,029,000	S	1,029,000	2020-2021	Г
CDA Avenue: Reconstruct & Streetscaping (2nd Street - 5th Street) [LID \$\$?]	\$	1,100,000	S	1,200,000	2020-2021	Г
Downtown Greenspace - Sherman Pocket Park Acquisition	\$	200,000	\$	400,000	2020-2021	Г
Atlas Project Area -Potential Park Additional Improvements	\$	2,720,000	\$	2,992,000	2020-2021	Г
Atlas Project Area - Potential Park Support/Revenue Improvements	S	480,000	S	528,000	2020-2021	Г
Atlas Project Area - Potential Park Support/Revenue Improvements	\$	910,000	S	1,001,000	2020-2021	Г
Atlas Project Area - BNSF R-O-W West of Beebe	S		S			
UI: CDA Technology & Innovation Center Initiative	S	-	S	-		Г
Subtotal	S	7,529,000	S	8,629,000		Г
FOUR CORNER MASTER PLAN ELEMENTS:*						1
HARBOR-CENTER-DOG-PARK (BLM Parcel)	\$	85,000	s	106,250	2020-2021	1
SKATE PARK (City and BLM Parcel) - 2nd Phase	\$	400,000	\$	500,000	2020-2021	1
HARBOR CENTER OUTDOOR CLASSROOM (City and BLM Parcel)	\$	50,000	\$	62,500	2020-2021	1
HARBOR-CENTER-SMALL SHELTERS (City-Parcel)	\$	100,000	\$	125,000	2020-2021	1
HARBOR RESTROOM (City Parcel)	\$	180,000	8	225,000	2020-2021	1
HARBOR CENTER DOCK (City Parcel)	S	600,000	s	750,000	2020-2021	1
FUTSAL COURTS (BLM Parcel)	\$	60,000	s	75,000	2020-2021	1
BOULDERING PARK/ROPES COURSE (BLM Parcel)	\$	250,000	8	312,500	2020-2021	1
RIVER TO HUBBARD COMMUTER TRAIL (BLM Parcel)	\$	240,000	8	300,000	2020-2021	1
LACROSSE PARK PARKING LOT (BLM Parcel) (\$1,020,000)	S	280,000	S	350,000	2020-2021	
LACROSEE PARK RESTROOM and Picnic Shelter (BLM Parcel)	S	300,000	S	375,000	2020-2021	
LACROSSE-PARK (BLM-Parcel)-	s	520,000	s	650,000	2020-2021	Г
LACROSSE SITE REMEDIATION (BLM Parcel)	S	390,000	S	487,500	2020-2021	
LACROSSE PARK ARBORETUM (BLM Parcel)	S	100,000	s	125,000	2020-2021	
BIKE PARK TRAIL SYSTEM (BLM Parcel)	\$	200,000	\$	250,000	2020-2021	1
GRAVEL WALKING PATH (BLM Parcel)	\$	40,000	\$	50,000	2020-2021	
LACROSSE PARK PICKLEBALL COURTS (BLM Parcel)	\$	60,000	s	75,000	2020-2021	
SPOKANE RIVER PICNIC SHELTER (BLM Parcel)	\$	150,000	S	187,500	2020-2021	
HARBOR CENTER RIVER OVERLOOKS (City Parcel)	\$	100,000	8	125,000	2020-2021	
HARBOR CENTER PARKING LOT AND PLAZA (City and BLM Parcel)	8	1,100,000	8	1,375,000	2020-2021	1
HARBOR CENTER BOARDWALK (City Parcel)	S	700,000	S	875,000	2020-2021	1
LACROSSE PARK-CENTENNIAL TRAIL (BLM Parcel)	8	580,000	\$	725,000	2020-2021	1
Subtotal	S	1,160,000	S	1,450,000		1
Grand Total	\$	8,689,000	s	10,079,000		1

^{* =} High end costs derived via a 25% cost escalation factor.

University of Idaho TECHNOLOGY AND INNOVATION CENTER in Coeur d'Alene



"Catfish" underwater drone project launches with IWRRI (U of I Idaho Water Resources Research Institute)
Donor: Rumble Family

Unicep donation of \$25,000 robotic manufacturing platform

2018

THE FUTURE

2025

U of I celebrates end of campaign

Inspire Idaho launches

NIC receives \$307,700 from Idaho legislature to expand popular Computer Science program

First U of I Computer Science graduate in CdA (wins U of I Outstanding Computer Science Student Award)

Successful launch of the Cooperative (co-op) Education program

First Chinese middle school student Coding Camp Launch Health Informatics in CdA

U of I assistantships for NIC faculty pursuing advanced degrees

Vision created for prospective U of I Technology and Innovation Center in CDA

Launch Fundraising Campaign for U of I Technology and Innovation Center in CDA

Virtual Technology and Design Lab established at U of I Research Park

ABET accreditation review for Computer Science in Moscow and CdA

Cybersecurity Distributed Testbed Laboratory opens (connected across the state)

A 1

Online CS 112, developed at U of I CdA, fully engaged to fulfill state mandate of computer science course in every Idaho high school

Launch Idaho Entrepreneurs in CdA

Launch Health Informatics in CdA

Launch Smart City Initiative Coeur d'Alene


Grand Opening University of Idaho Technology and Innovation Building

UI introduces additional teaching and research services in computer science, engineering, and entrepreneurship

VISION



With highly engaged industry partners and an innovative curriculum, U of I's research and teaching offerings in computer science, engineering, and entropreneurship have led to a destination program. Hundreds of students are engaged in Coeur d'Alene with a significant number from around the country and the world. World-class faculty and state-of-the-art facilities are leading to greater economic developments in Northern Idaho.



igniteCDA Parcel Atlas to Beebe



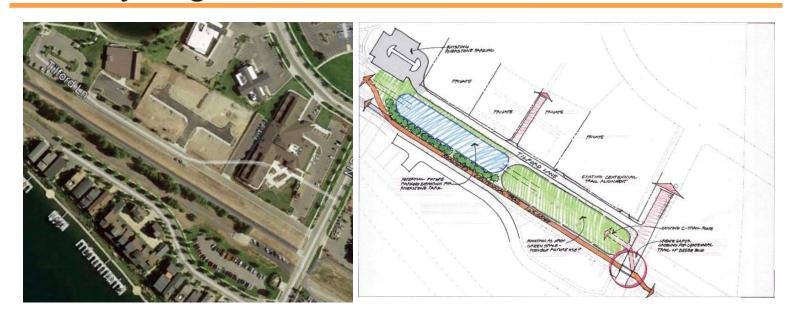








City & ignite CDA Parcels Atlas to Beebe











Parks and Recreation Commission Prioritization

Priority	Atlas Waterfront Priority				
	Additional Pedestrian Accesses to River				
	Beach with Accessible Beach Area				
1 Desired park amenity that can't be cost efficiently constructed in the future	Accessible Kayak / Stand Up Paddle Board Launch				
	Water Access Dog Park				
	Natural Style Playground				
	Food Truck Vendor Area				
	Park Maintenance Building				
	Vendor / Police Building				
	Suzanne Trail Crossing w/ Calming				
2	Day Use Docks				
Desired park amenity that can be cost efficiently constructed in the future	Vendor Docks				
3	Annual Lease Docks				
Potential park amenity that requires additional cost analysis and public input	West Day Use Docks				
	Landscape Water Feature				
Priority	Lacrosse Park Priority				
1	Lacrosse Rd and Signal Bases / Conduits				
Desired park amonity that con't be cost afficiently	Parking Lot				
Desired park amenity that can't be cost efficiently constructed in the future	Site Remediation with Dryland Native Grasses				
outside in the later	Lacrosse Park Restroom and Picnic Shelter				
2 Desired park amenity that can be cost efficiently constructed in the future	Gravel Walking Paths				
	Spokane River Picnic Shelter				









Parks and Recreation Commission Prioritization

Priority	Atlas Waterfront	Estin	nated Cost	Ru	nning Total
	Additional Pedestrian Accesses to River	\$	1,300,000	\$	1,300,000
	Beach with Accessible Beach Area	\$	650,000	\$	1,950,000
	Accessible Kayak/SUP Board Launch	\$	250,000	\$	2,200,000
	Water Access Dog Park	\$	65,000	\$	2,265,000
	Natural Style Playground	\$	75,000	\$	2.340.000
Desired park amenity that can't be cost efficiently constructed in	Food Truck Vendor Area	\$	50,000	\$	2,390,000
	Park Maintenance Building	\$	115,000	\$	2,505,000
	Vendor / Police Building	\$	115,000	\$	2,620,000
the future without substantial and costly impacts to existing	Suzanne Trail Crossing w/ Calming	\$	100,000	\$	2,720,000
parking infrastructure.	Atlas Waterfront Subtotal	\$	2,720,000		
	Lacrosse Park				
	Lacrosse Rd and Signal Bases / Conduits	\$	890,000	\$	3,610,000
	Parking Lot	\$	280,000	\$	3,890,000
	Site Remediation with Dryland Native Grasses	\$	390,000	\$	4,280,000
	Lacrosse Park Restroom and Picnic Shelter	\$	300,000	\$	4,580,000
	Lacrosse Park Subtotal	\$	1,860,000		
	Atlas Waterfront				
	East Day Use Docks	\$	240,000		4,820,000
	East Vendor Docks	\$	240,000	\$	5,060,000
Desired park amenity that can be cost efficiently constructed in the future without impacting existing park infrastructure.	Atlas Waterfront Subtotal	\$	480,000		
	Lacrosse Park				
the later without impacting entering pain imacticutors.	Gravel Walking Paths	\$	40,000	\$	5,100,000
	Spokane River Picnic Shelter	\$	150,000	\$	5,250,000
	Lacrosse Park Subtotal	\$	190,000		
	Atlas Waterfront				
3. Potential park amenity that requires additional cost analysis and	West Annual Lease Docks	\$	720.000	\$	5.970.000
public input.	West Day Use Docks	\$	150.000	\$	6.120.000
public input.	Landscape Water Feature	\$	40,000	\$	6,160,000
	Atlas Waterfront Subtotal	\$	910,000		









Discussion



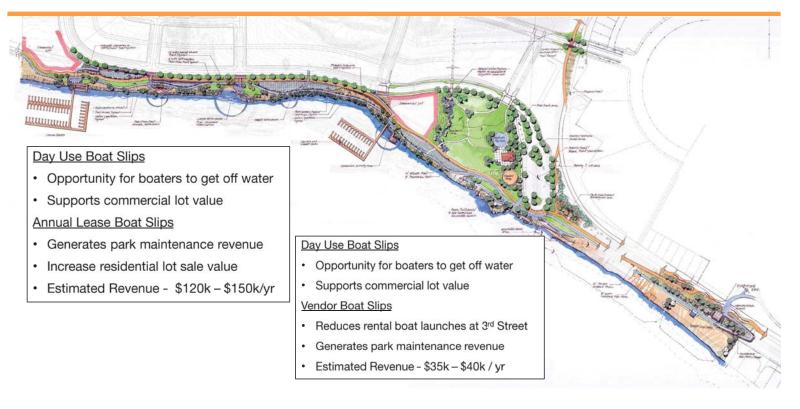






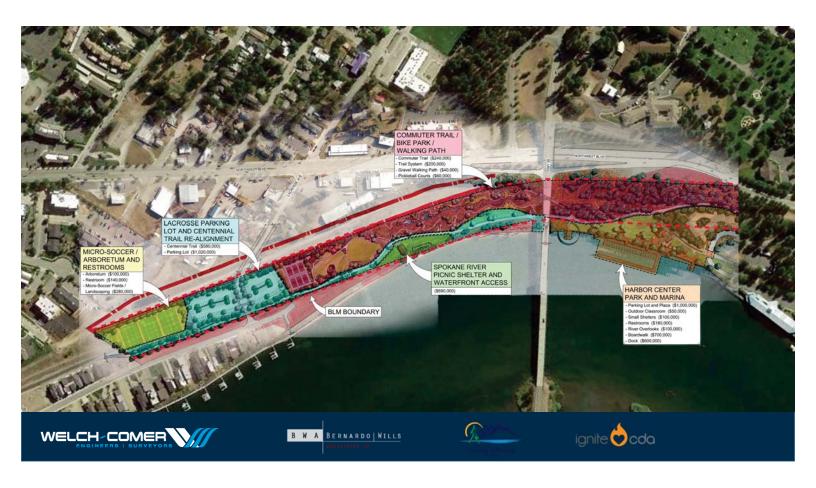


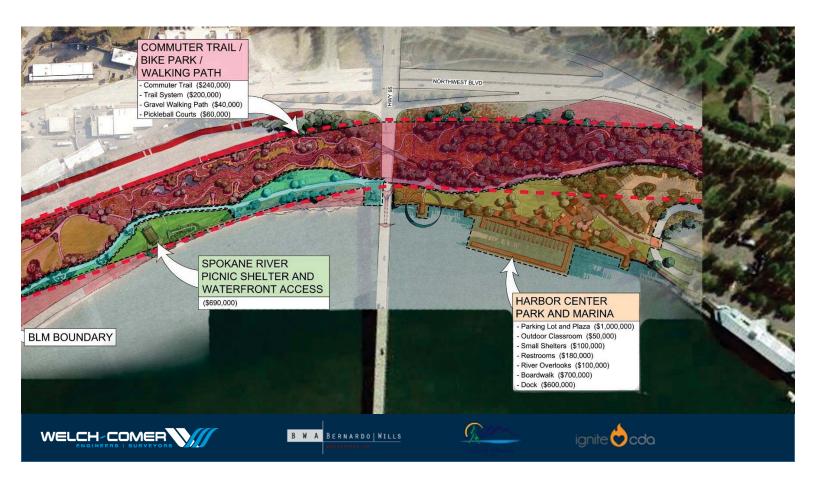
Docks



BLM Corridor



















Detail Concept Slides






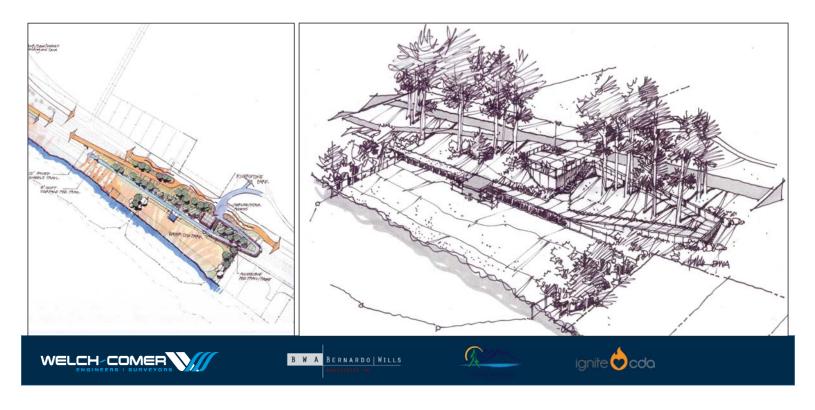





Water Access Dog Park



Water Access Dog Park and Riverstone Connection



Restored Beach




Accessible Beach



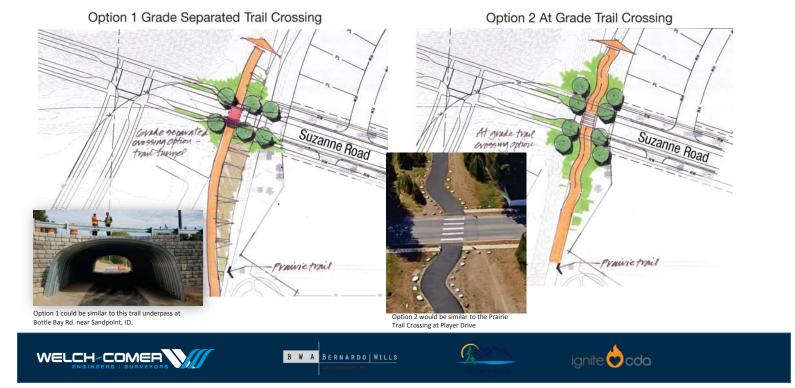
Accessible Kayak/SUP Launch



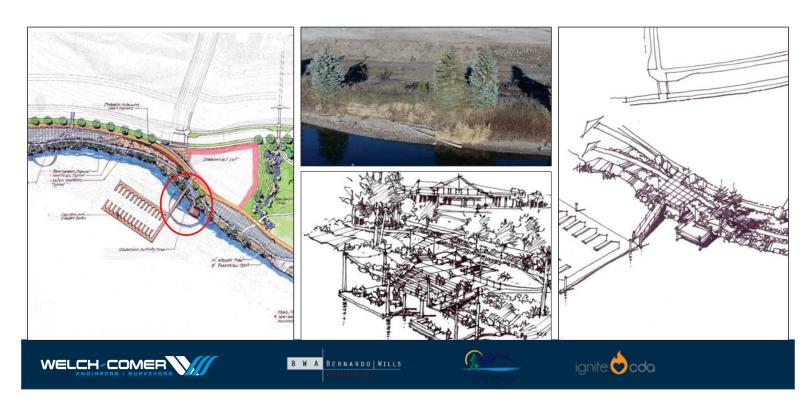
Playground



Prairie Trail Crossing Options at Suzanne Road




Water Access & Shoreline Stabilization



Water Access & Shoreline Stabilization



Water Access & Shoreline Stabilization



Water Access & Shoreline Stabilization



Water Access & Shoreline Stabilization

